CARIBBEAN COASTAL OCEAN OBSERVING SYSTEM



# CariCOOS - Marine Spatial Planning Initiative in Support to the Caribbean Regional Ocean Partnership

Data Managers Meeting
Wednesday, March 13, 2013
Double Tree Hilton by Hilton, San Juan, PR

Presented by

Luis D. Aponte-Bermúdez, Ph.D., P.E.


Email: luisd.aponte@upr.edu

Associate Professor – UPRM & CariCOOS Co-PI Department of Civil Engineering and Surveying

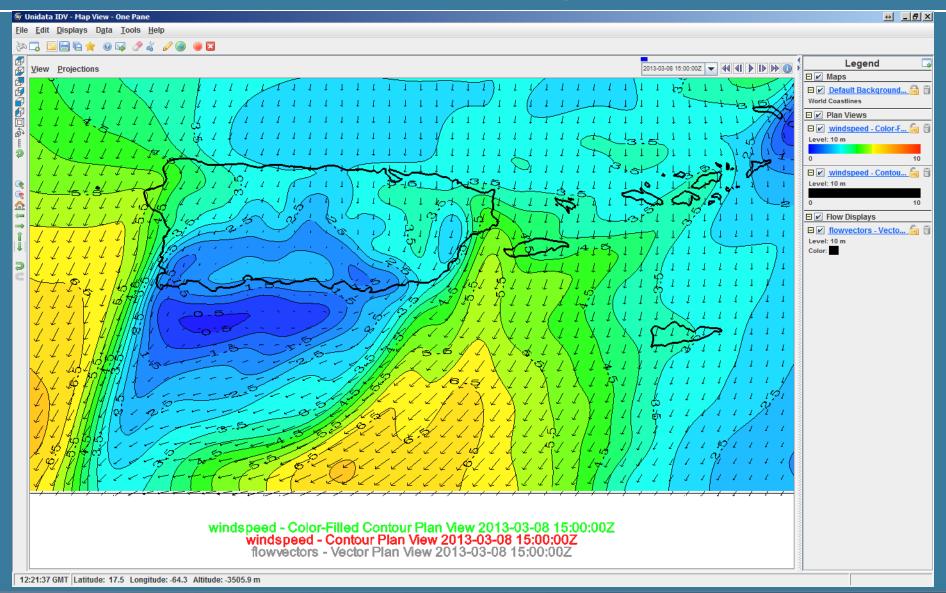



### **CariCOOS MSP Initiative**

- Recently CariCOOS as implemented an ArcGIS Server in order to disseminate its models products:
  - Winds
  - Waves
  - Currents
  - Ocean Color
  - Storm Surge Simulation

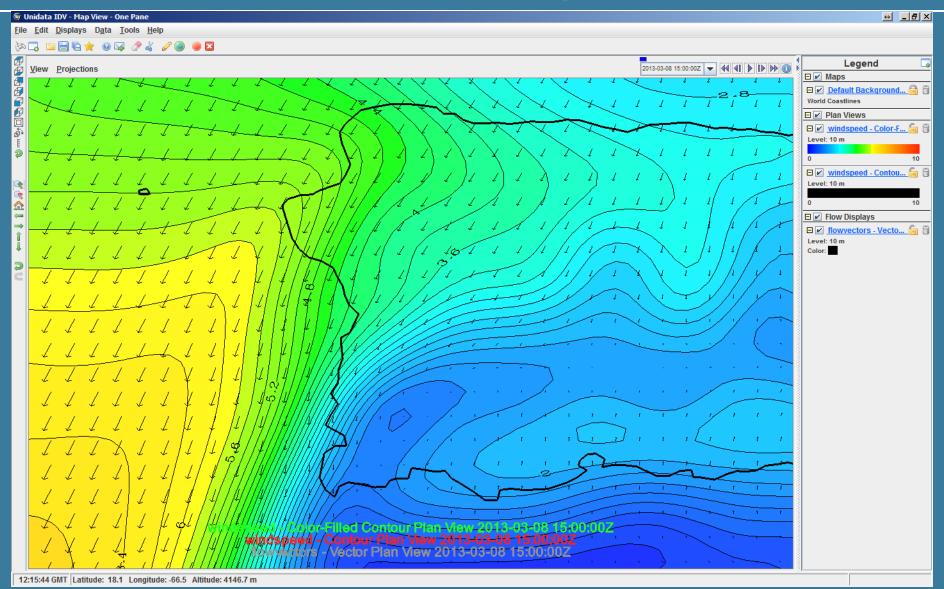



# Wind – CariCOOS High-Res WRF



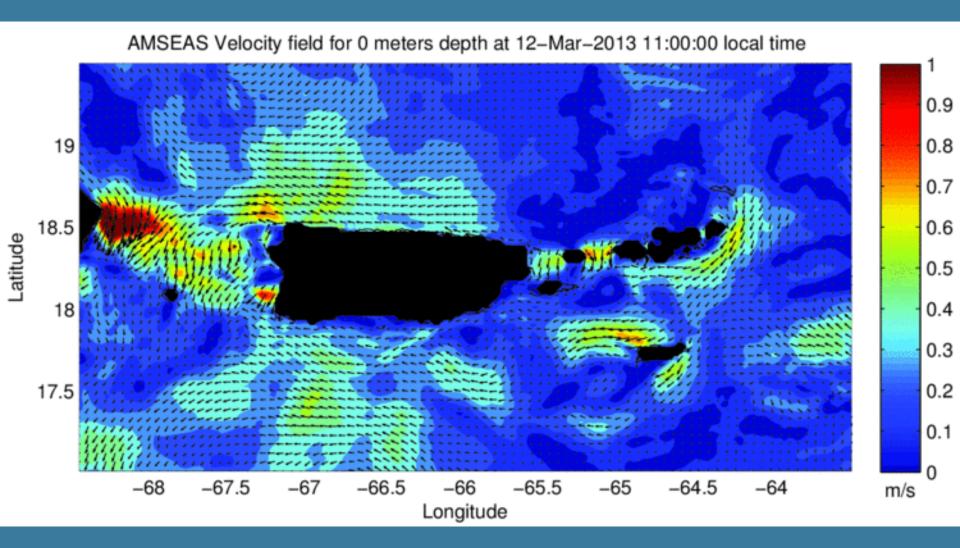


# Wind – CariCOOS High-Res WRF





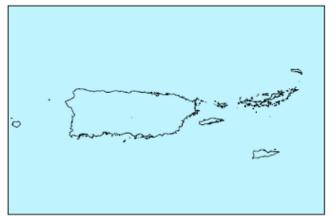
### Currents – CariCOOS AmSeas NCOM

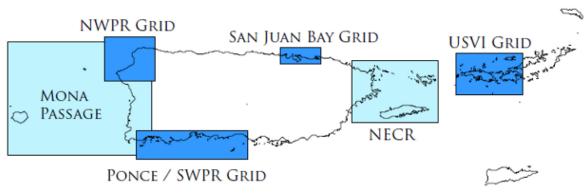


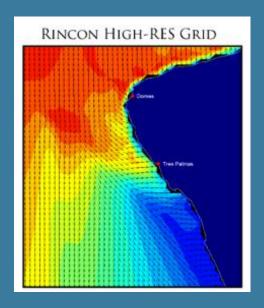


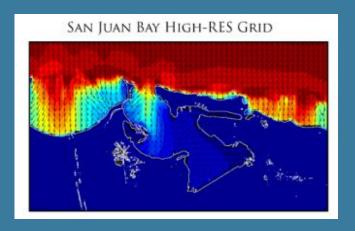
### **Waves - CariCOOS Swan Nearshore Wave Model**

#### CLICK BELOW FOR THE PUERTO RICO / USVI GRID

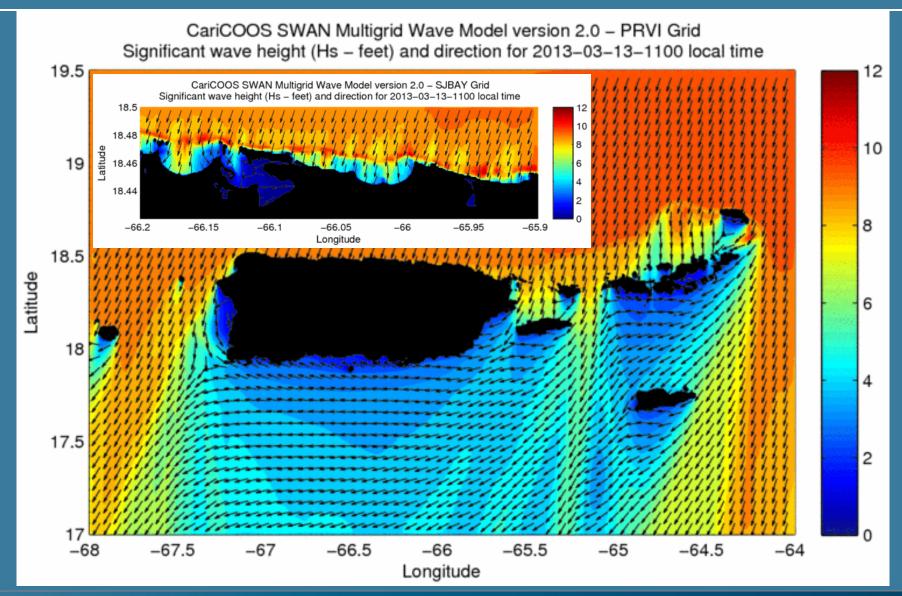








### **Waves - CariCOOS Swan Nearshore Wave Model**





# Caribbean IOOS: Storm Surge Simulation


 Dissemination Strom Surge Models (Currently under CariCOOS test bed ArcGIS Server)





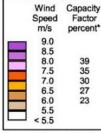
# Caribbean IOOS: Storm Surge Simulation





## **U.S. Department of Energy**

National Renewable Energy Laboratory

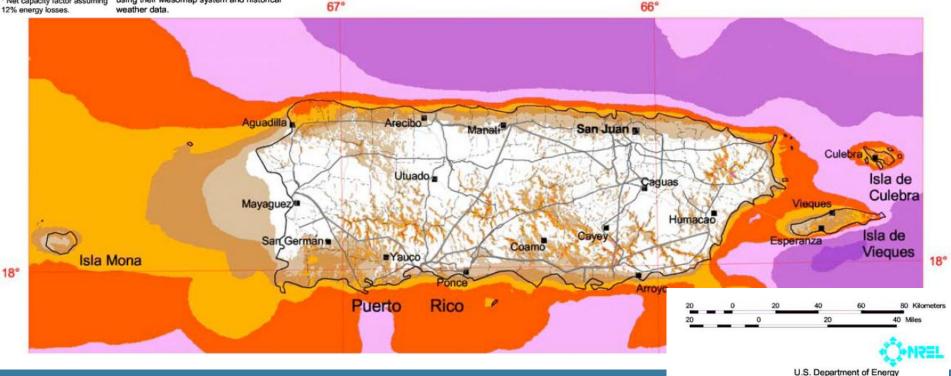


Net capacity factor assuming



The annual wind speed estimates for this map were produced by AWS Truewind using their Mesomap system and historical

#### Puerto Rico - 100 m Wind Speed



National Renewable Energy Laboratory



### **CariCOOS MSP Initiative**

### Looking forward to work with the CROP



Luis D. Aponte-Bermúdez, Ph.D., P.E. CariCOOS – Wind Engineer and GIS Specialist

Email: luisd.aponte@upr.edu

Cell (787) 217-2957

Office (787) 832-4040 x3421

